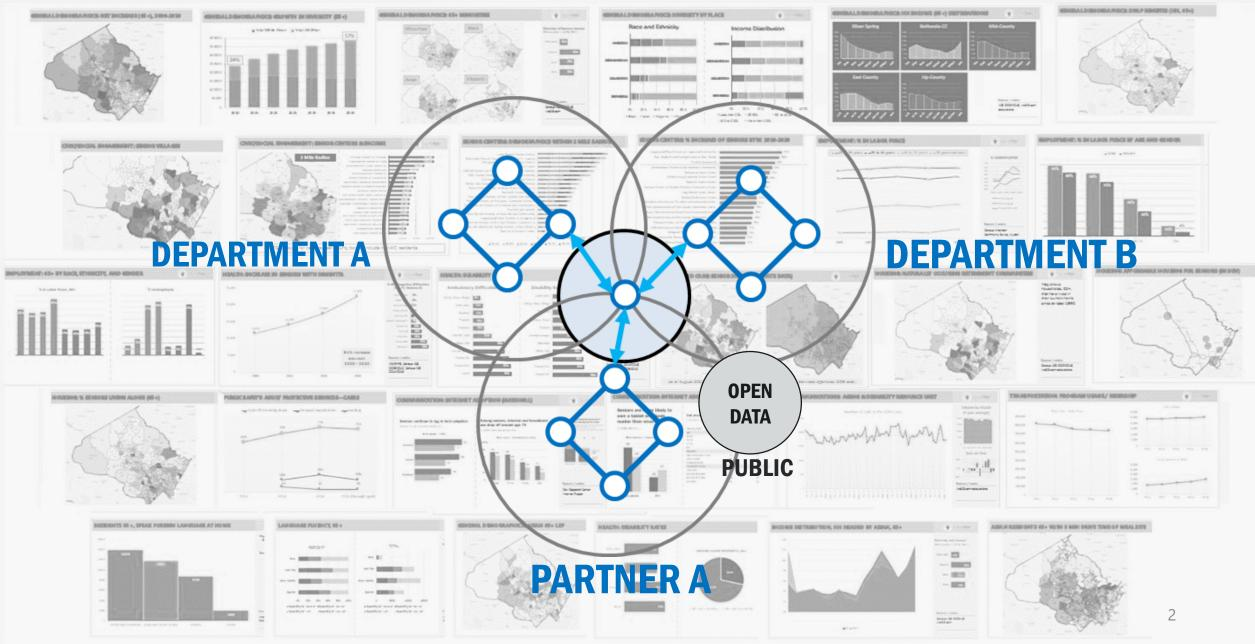


OUR PLAN TO ELIMINATE FATALITIES AND SERIOUS INJURIES ON OUR ROADS BY 2030 PRESENTATION TO MID-COUNTY CAB + 02/18/20

COORDINATOR'S ROLE IN VISION ZERO







VISION ZERO PRINCIPLES




1. Transportation–related deaths and severe injuries are **preventable and unacceptable**.

2. Human life takes priority over mobility and other objectives of the road system. The road system should be safe for all users, for all modes of transportation, in all communities, and for people of all ages and abilities.

3. Human **error is inevitable**; the transportation system should be designed to anticipate error so the consequences are not severe injury or death.

 Driver Cone of Vision by Vehicle Speed



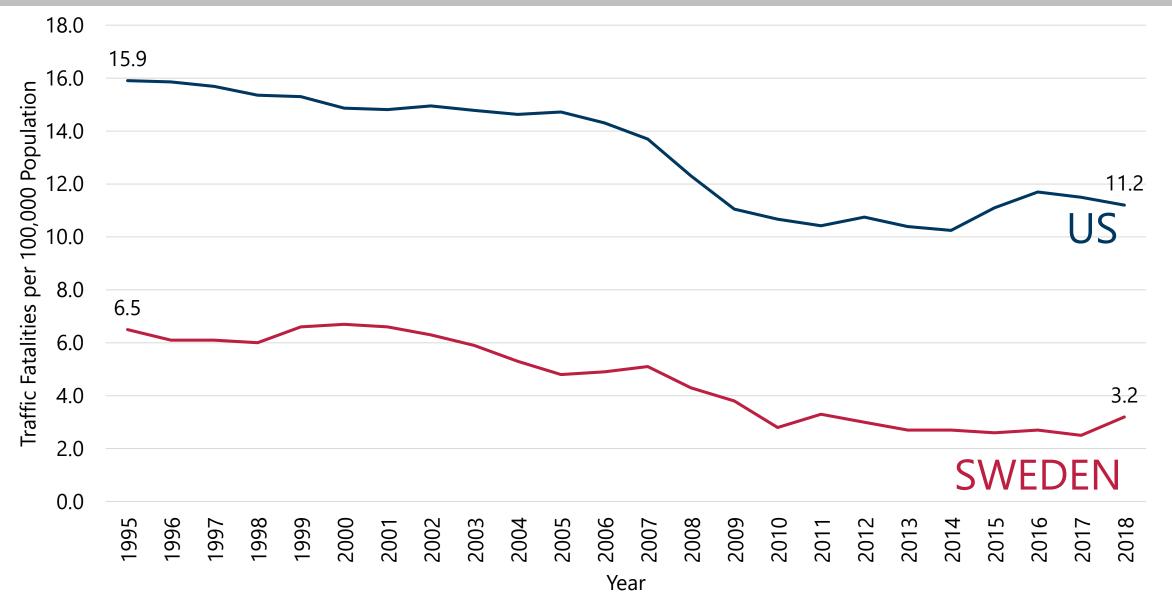
4. People are inherently vulnerable, and speed is a fundamental predictor of crash survival. The transportation system should be designed for speeds that protect human life.

5. Safe human behaviors, education, and enforcement are essential contributors to a safe system.

6. Policies and practices at all levels of government need to align, making safety the highest priority for roadways.

Graphic courtesy of: Vision Zero Network

VISION ZERO – SWEDEN'S RESULTS VS. US



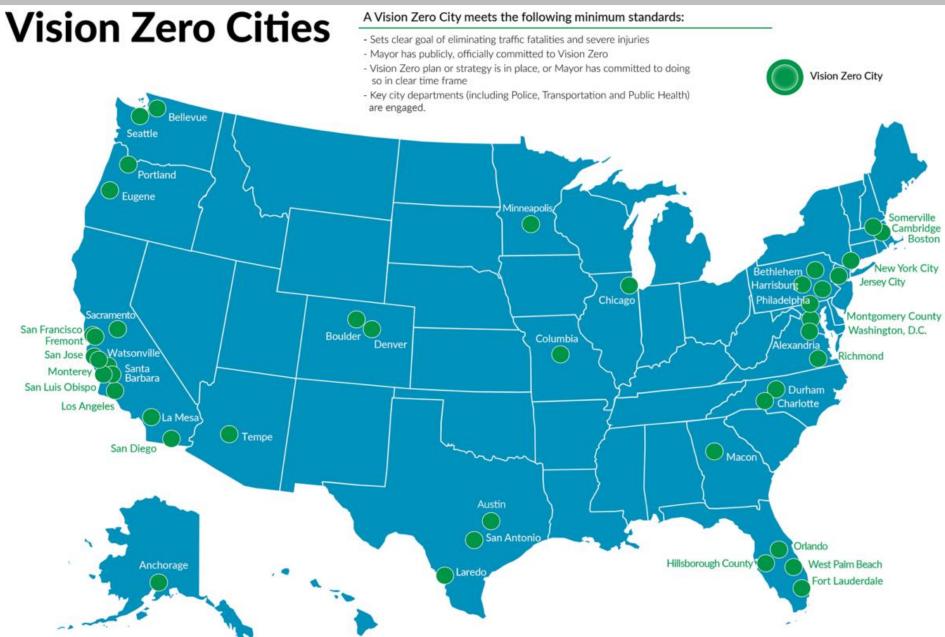
5

VISION

7FRO

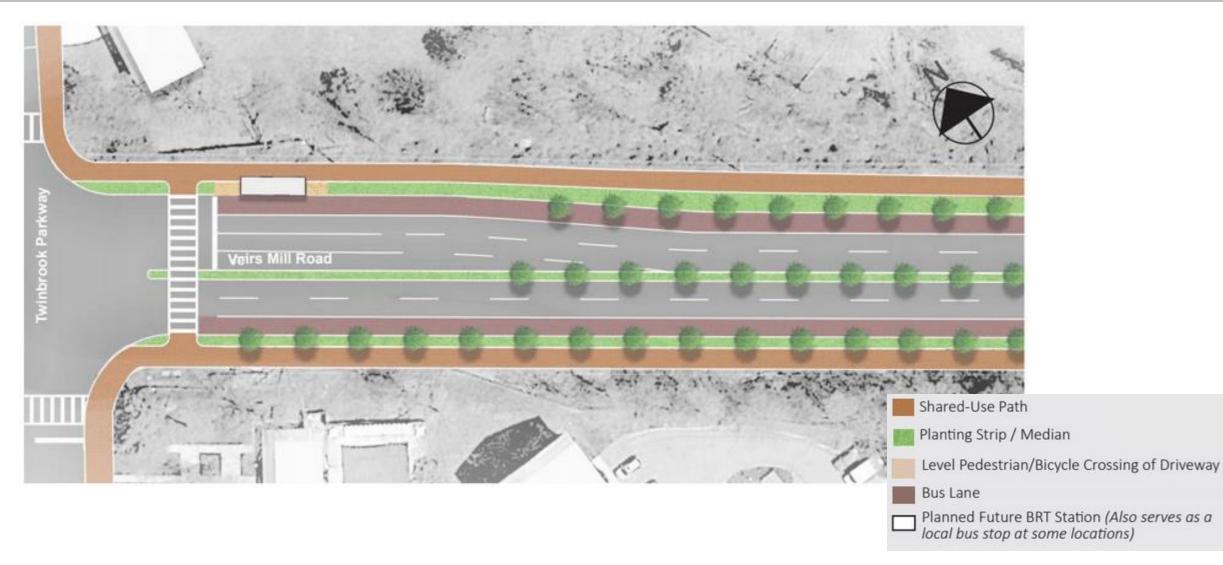
VISION ZERO CITIES AND COUNTIES

VISION ZERO



CREATING COMPLETE STREETS





Graphic courtesy of: Planning Dept. (Draft design, not official)

CREATING COMPLETE STREETS





Photo Credit: MCDOT, Used with permission



Photo Credit: Wikimedia/<u>KJBurns</u>, Licensed under Creative Commons

SIGNAL TIMING



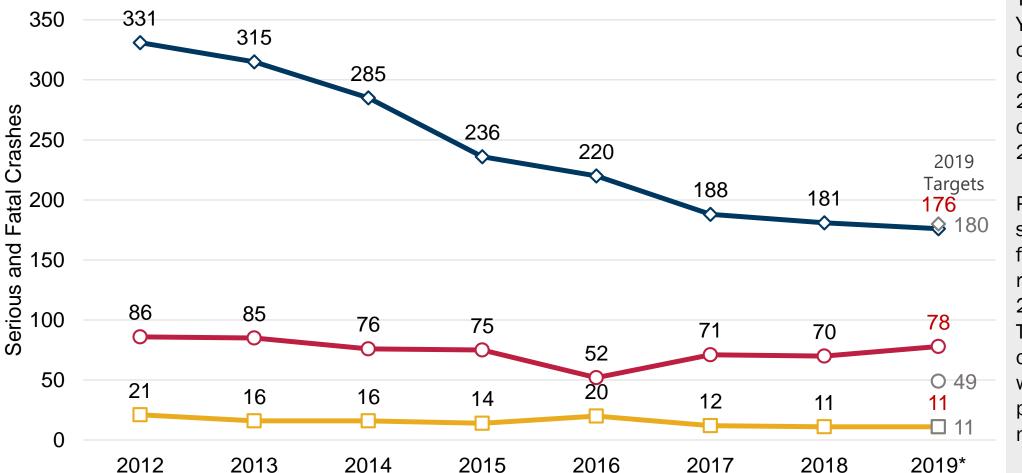






SERIOUS & FATAL CRASHES BY YEAR





The Vision Zero Two-Year Action Plan set out reduction targets of 20% and 35% in 2018 and 2019 compared to the 2012-2016 average.

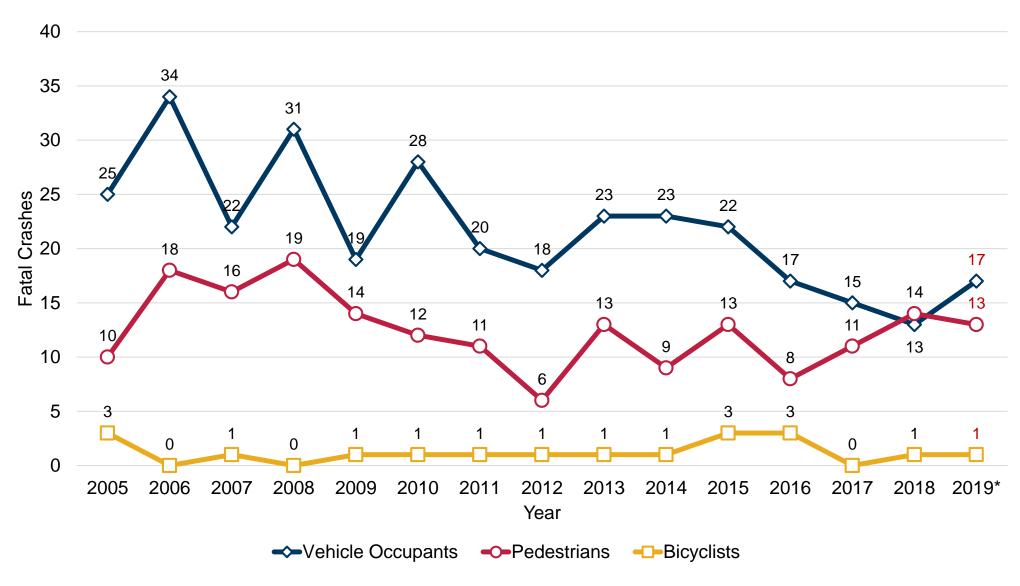
Preliminary 2019 data show 265 serious and fatal collisions, a 28% reduction from the 2012-2016 average. Targets for vehicle occupants and cyclists were met, but pedestrian crashes did not meet the target.

Vehicle Occupants - Pedestrians - Bicyclists - VO Target - Ped Target - Bike Target

Source: MCPD

*2019 data are preliminary and subject to change

FATAL CRASHES BY YEAR





In 2019, there were **31 fatal crashes with 32 fatalities**. This matches the 2014-2018 5-year historical average.

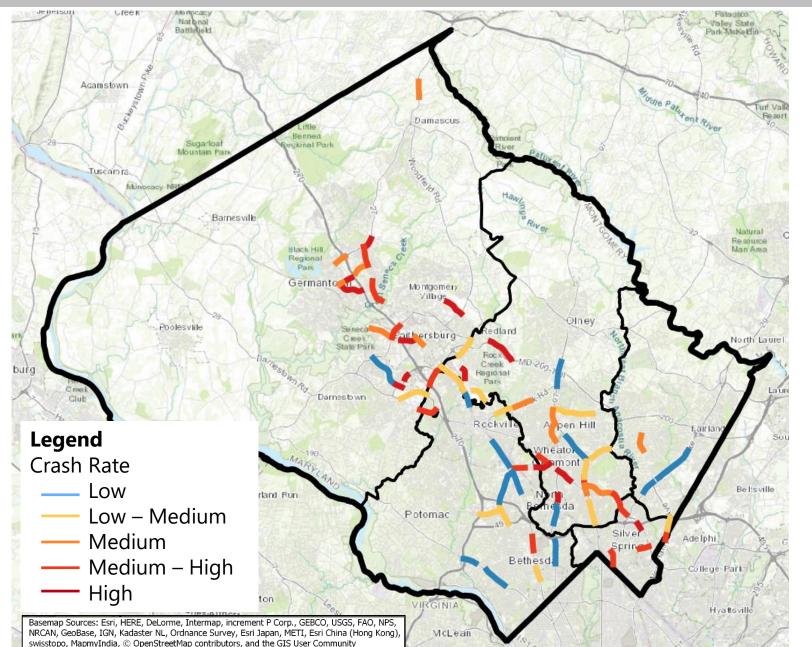
After four consecutive years of decline and a record low in 2018, the number of fatal crashes for vehicle occupants increased in 2019.

There was one fewer pedestrian fatality in 2019 compared to 2018. Nationwide, pedestrian fatalities are increasing by 35% from 2008 to 2017.

Source: MCPD Collision Reconstruction Unit *2019 data are preliminary and subject to change

HIGH INJURY NETWORK

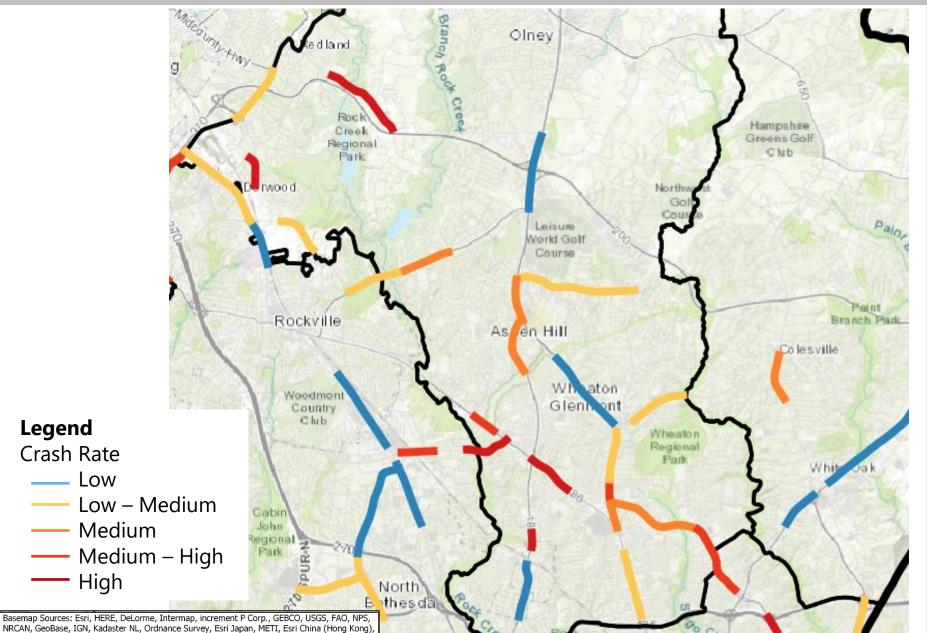




The High Injury Network (HIN) identifies roadway segments that have a higher amount of crashes (at least one crash per mile per year) relative to the amount of traffic on that road. MCDOT will use this initial list to identify roadways for engineering improvements.

HIGH INJURY NETWORK IN MID-COUNTY



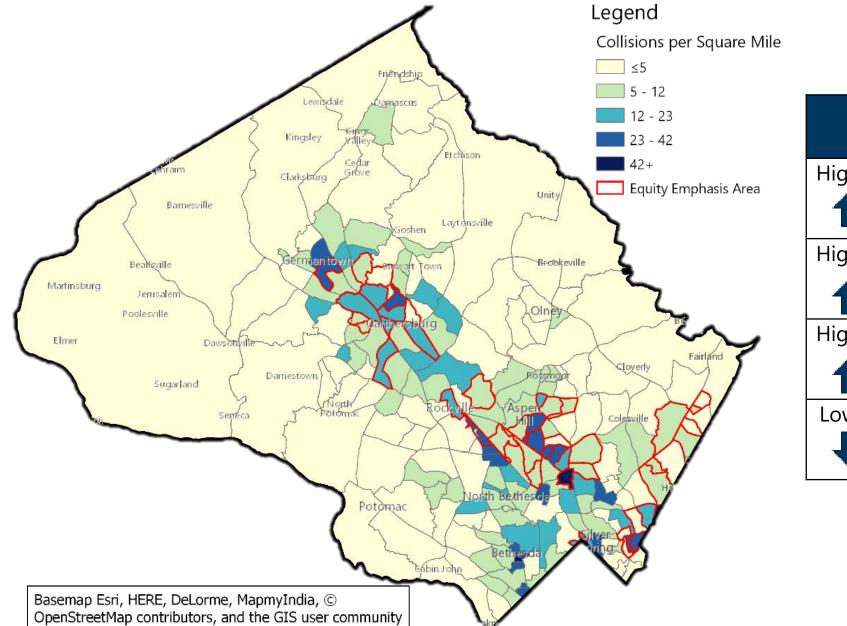


swisstopo, MapmyIndia, © OpenStreetMap contributors, and the GIS User Community

The High Injury Network (HIN) roadways of concern in Mid-County are mainly located in Wheaton, Glenmont, and Aspen Hill. With the exceptions of Bel Pre Rd, Crabbs Branch Way, and E Gude Dr, and Shady Grove Rd, these HIN roadways are controlled and maintained by the State Highway Administration.

SEVERE AND FATAL COLLISIONS BY CENSUS TRACT





Crash Density was <u>higher</u> in			
neighborhoods with			
ligher	Percentage of households that speak English less than "very well"		
ligher	Percentage of population that is Hispanic or Latino		
ligher	Percentage of households below the poverty level		
ower	Median age		

TWO-YEAR ACTION PLAN – ACTION ITEMS





Engineering

- Design facilities that prioritize safety above all else
- Key Outcome: Reductions in severe and fatal collisions in High Injury Network (HIN)



Enforcement

- Encourage safe behaviors using evidence-based high visibility enforcement
- Key Outcome: Hours of dedicated enforcement for factors contributing to severe and fatal collisions



Education

- Engage the public to promote the importance of traffic laws and safe behaviors
- Key Outcome: Increased awareness of dangerous driving, biking, and walking behaviors



Traffic Incident Management

- Ensure that when a collision occurs, prompt care is provided
- Key Outcome: Maintain response times for traffic collisions with injuries based on dept. standards

Law, Policy, and Advocacy



Improve the way traffic safety is managed by changing codes, laws, and policies that do not align with Vision Zero
Key Outcome: Passage of significant laws and policies required to implement Vision Zero



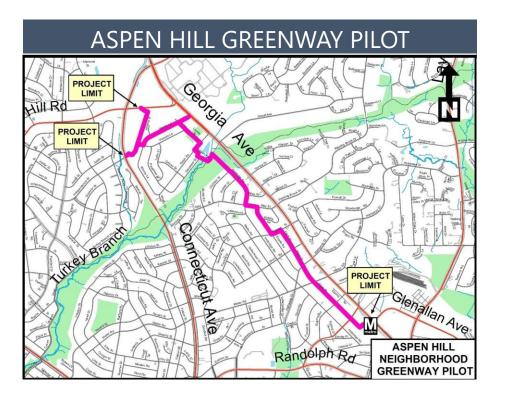
RECOMMENDED CIP BUDGET HIGHLIGHTS




- \$266.6 Million for Vision Zero related projects
 - 26 pedestrian and bikeway projects
 - Vision Zero incorporated into 16 road and bridge projects
- \$23.9 Million in additional funding
 - \$9.3 Million for Pedestrian Safety CIP
 - \$4.5 Million for Purple Line BiPPA
 - \$4.2 Million for filling in sidewalk gaps
 - o \$2.0 Million for Amherst Ave. bikeway
 - \$1.9 Million for lighting along Seven Locks Rd Bikeway
 - \$1.3 Million for minor bikeway projects
 - \$0.7 Million for widening Good Hope Rd sidewalk project

PROJECTS UNDERWAY OR PLANNED











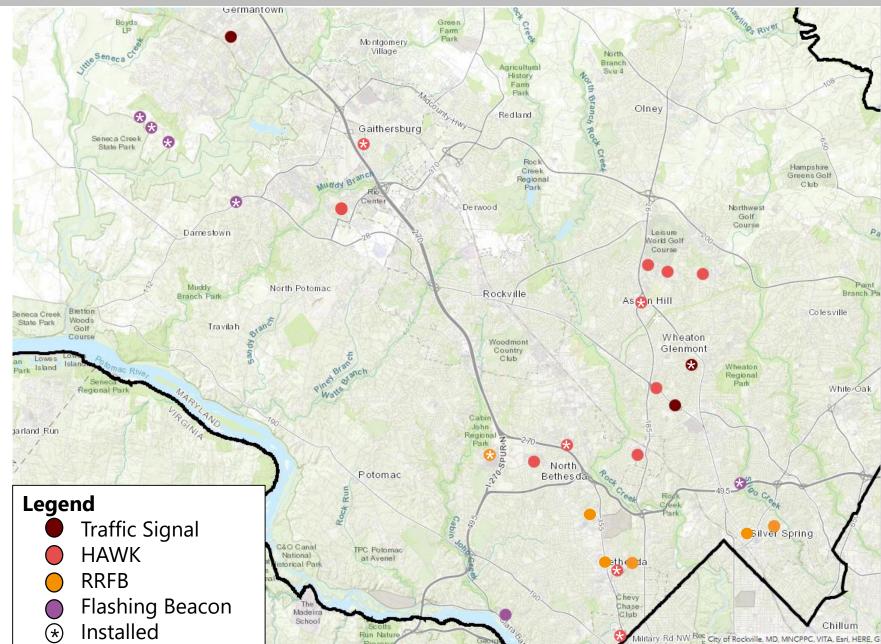
VEIRS MILL RD HAWK BEACON & TRAFFIC SIGNAL

FOREST GLEN PASSAGEWAY

NEW TRAFFIC SIGNALS & PED BEACONS

NEW SIGNALS AND BEACONS





Scheduled to be installed are: <u>Traffic Signal:</u>

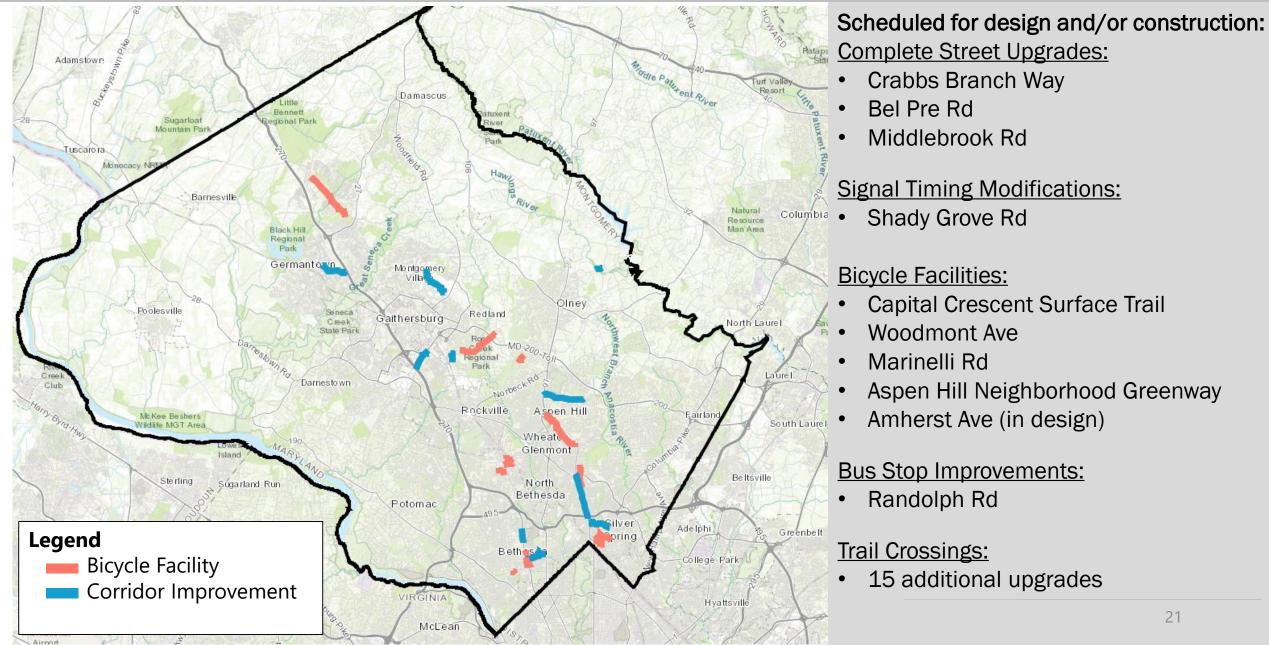
- Wisteria Dr & Crystal Rock Dr
- MD 586 & Norris Dr (SHA)
 HAWK Beacons:
- Willard Ave. & The Hills Plaza (Activation this winter)
- Democracy Blvd. & Walter Johnson HS
- Summit Ave & Brookfield Dr
- Bel Pre Rd (upgrade existing RRFBs)
- MD 586 & Andrew St (SHA)
- Muddy Branch & Muddy Branch Square Shopping Center

Rectangular Rapid Flashing Beacons:

- East West Highway & Edgevale St (SHA)
- Dale Drive & Dartmouth Ave
- West Cedar Lane & Cedarcrest
- Wisconsin Ave & Commerce Lane / Avondale Street
- Georgia Ave & Fenwick Lane Flashing Beacon:
- MacArthur Blvd & Dunrobbin Dr

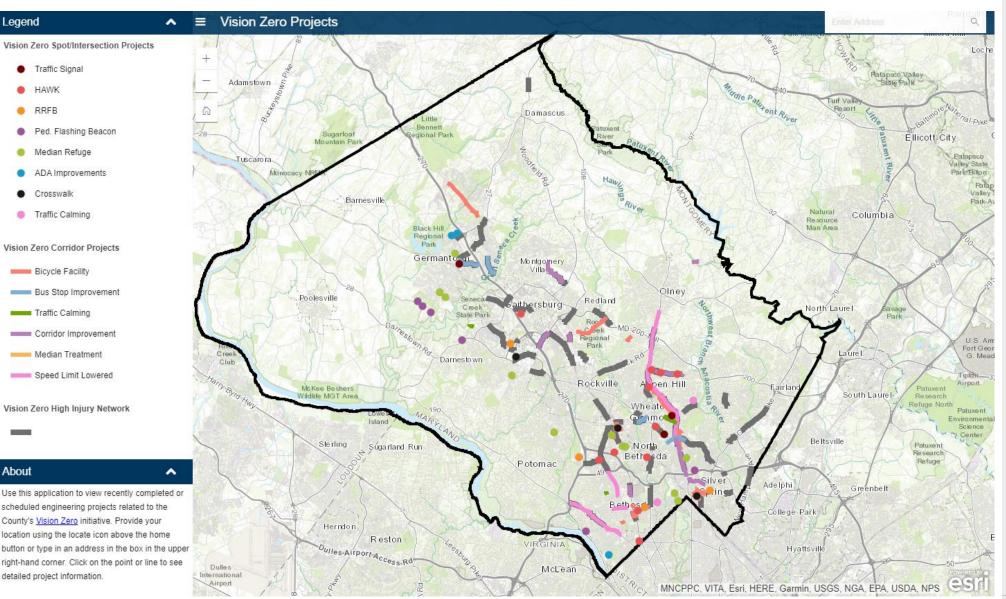
CORRIDOR IMPROVEMENTS





VISION ZERO PROJECT MAP

VISION ZERO



MCDOT and CountyStat developed an interactive project map to highlight Vision Zero related projects happening across the county.

Since the initial launch of the map, SHA projects have been included such as speed limit reductions on major highways and signal projects.

The map can be found on the <u>Vision Zero homepage</u>.

HIGH VISIBILITY ENFORCEMENT








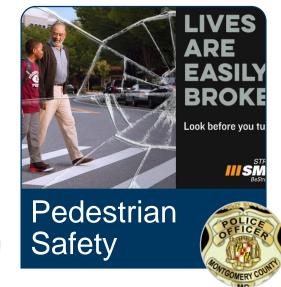












MCPD utilizes the Maryland Highway Safety Office's high visibility enforcement (HVE) calendar to perform regular stepped up enforcement all year round. MCPD utilizes analyses from MHSO, Traffic Division data analyst, and CountyStat to identify hotspots for crashes.

Enforcement is typically tied with education to inform residents of the dangerous behaviors, ways to curb the behaviors, and explain why we perform high visibility enforcement.



Dangerous Behavior	Enforcement Activity	Effect on Crashes
Drivers not yielding to pedestrians at crosswalks	Targeted driver enforcement at crosswalks	23% pedestrian crashes
Impaired driving	Publicized sobriety checkpoints	17% alcohol related crashes
Driver excessive speeding	Automated speed enforcement	19% reduction in severe collisions

Sources: <u>NHTSA Countermeasures that Work, 8th Edition</u>, <u>IIHS</u>, <u>AAA Foundation for Traffic Safety</u>

If all U.S. communities had speed-camera programs like the one IIHS studied in Maryland's Montgomery County, more than **21,000 fatal or incapacitating injuries would have been prevented** in 2013.



-- IIHS Study of Montgomery County Automated Enforcement

VISION ZERO HOMEPAGE & SOCIAL MEDIA



VZ Home About Action Plan Your Participation Calendar VZ Data Equity Additional Resources Contact

VISIONZER

MONTGOMERY COUNTY'S GOAL TO END TRAFFIC DEATHS

County Executive Elrich Committed to Improving Pedestrian Safety

Montgomery County Executive Marc Elrich is committed to the Vision Zero Initiative to eliminate traffic deaths in the County. He is working with many departments and agencies to create steps that will make the streets safer for pedestrians, bicyclists and drivers. One commitment is toward installing more high intensity activated crosswalk (HAWK) signal lights at key intersections around the County.

Learn more about HAWK signals



Montgomery County's Goal to End Traffic

Montgomery County is one of the first county governments in the United States to initiate a Vision Zero plan. The County has put resources in place to reduce severe and fatal collisions on County



Copy of Plan: http://montgomerycountymd.gov/visionzero/



GET INVOLVED GATEWAY





Service Requests

Request a fix for current roads, sidewalks, lights, pedestrian and bicycle facilities, etc.



General Feedback

Let us know what you think about or how to improve Vision Zero Montgomery County.



Educational Resources

Learn about helpful safety tips that will help facilitate our Vision Zero goals.

<u>mc311.com</u>

Twitter <u>@VisionZeroMC</u> visionzero@montgomerycountymd.gov



- Starts this spring
- Will be having open houses and pop-up events to gather community feedback on ideas to get to zero by 2030
- Stay tuned for dates, times, and locations in late March!

QUESTIONS?



